Nord Cour
2000
Louio School
ITEM No.:

AGENDA REQUEST FORM

THE SCHOOL BOARD OF BROWARD COUNTY, FLORIDA

Lolic School	MEETING DATE	2018-10-09 09:00 - Special Meeting	Special Order Request
ITEM No.:	AGENDA ITEM	SUPERINTENDENT'S RECOMMENDATION	Time
2.	CATEGORY	SELECT CATEGORY (OPTIONAL)	
TITLE:	DEPARTMENT	Board Member - District 7	Open Agenda Yes O No

Proclamation in Support of Broward County Penny for Transportation Referendum

REQUESTED ACTION:

To approve the Proclamation in Support of Broward County Penny for Transportation referendum.

SUMMARY EXPLANATION AND BACKGROUND:

The November 6, 2018 general election ballot will contain a referendum question to fund countywide transportation projects to relieve traffic congestion in all 31 municipalities. These projects will improve traffic signalization, County roadways, intersection improvements, senior mobility options, improve school zones, public transportation (bus and rail) and fund future investments in Broward's transportation system.

SCHOOL BOARD GOALS:

O Goal 1: High Quality Instruction	Goal 2: Continuous Improvement	O Goal 3: Effective Communication
------------------------------------	--------------------------------	-----------------------------------

FINANCIAL IMPACT:

There is no financial impact to the District.		
EXHIBITS: (List)		
• • • • • • • • • • • • • • • • • • • •	Paint (2) School Sofati, Brainste, County and C	
(1) Penny Tax Proclamation (2) Penny Tax Power	Point (3) School Salety Projects - County and C	лу
BOARD ACTION:	SOURCE OF ADDITIONAL INFORMATION:	
APPROVED AS AMENDED	Name: John J. Sullivan	Phone: 754-321-2600
(See Amendment Attached) (For Official School Board Records Office Only)	Name:	Phone:
THE SCHOOL BOARD OF BROWAF Senior Leader & Title	RD COUNTY, FLORIDA	
Nora Rupert - Chair	· Approved In Open	OCT 0 9 2018
	Board Meeting On:	
Signature		More Veynees
		School Board Shair
Electronic Signature		
		¥ ·

Item 2. Amendment October 9, 2018 Special Meeting

Motion to Amend (Carried)

Motion was made by Mrs. Good, seconded by Ms. Korn and carried, to amend the existing Proclamation in Support of Broward County Penny for Transportation Referendum by adding a ninth (9th) "Whereas," before "Now, Therefore," as shown below:

WHEREAS, the School Board requests an Inter-Local Agreement (ILA) with Broward County delineating details of improvements benefiting Broward County District schools.



The School Board of Broward County, Florida

PROCLAMATION

In Support of Broward County Penny for Transportation Referendum

WHEREAS, The School Board of Broward County, Florida, has 234 schools with over 270,000 students and more than 34,000 full and part-time employees; and

WHEREAS, the safety and security of our students and staff is our number one priority; and

WHEREAS, the Broward County Commission has placed the approval of a 1% Transportation Surtax Levy (Penny for Transportation Plan) before the County's voters as a referendum item on the November 6, 2018 ballot; and

WHEREAS, The School Board of Broward County, Florida, supports the goal of improving the safety of our students and staff within the Penny for Transportation plan; and

WHEREAS, the 30-year penny surtax is intended to reduce traffic congestion, improve roads and bridges, enhance traffic light timing, develop safe sidewalks and bike paths, expand mass transit, fully fund special needs/on-demand services, fully fund community shuttles, connect greenways, and enhance school safety zones; and

WHEREAS, the Penny for Transportation plan will improve the safety of our students by improving sidewalks, crosswalks, lighting and traffic safety at 80 schools, and fund an additional 40 miles of sidewalks where none currently exist; and

WHEREAS, the referendum would establish a dedicated source of funding for countywide transportation system improvements, including school safety zones, through the levy of a 30-year, 1 cent surtax; and

WHEREAS, intersection enhancements contained within the Penny for Transportation plan will improve traffic flow and the safety and efficiency of the District's bus fleet.

WHEREAS, the School Board requests an Inter-Local Agreement (ILA) with Broward County delineating details of improvements benefiting Broward County District schools.


NOW, THEREFORE, be it resolved that The School Board of Broward County, Florida, hereby extends its support of the Broward County Penny for Transportation referendum, which is on the November ballot;


Given at Fort Lauderdale, Florida this 9th Day of October, 2018.

THE SCHOOL BOARD OF BROWARD COUNTY, FLORIDA

Nora Rupert, Chain


unce Robert W. Runcie, Superintendent of Schools







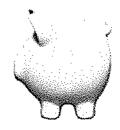




Overview of the Plan

- Collaborative plan with projects in every community
- Prioritizing connectivity and congestion relief
- Dedicated transportation-specific funding; kept in a "locked box" only for that purpose
- Independent Oversight Committee manages
- When projects are completed, tax expires
- Makes us eligible for a larger share of state and federal funds (brings back our own tax dollars)









Broward County Is Built-Out But Growing





- Broward is growing
 - 1.9 million population and growing
 - · 64 households move to Broward each day
 - The County is physically constrained by the Everglades to the west and ocean to the east = "built-out"
- Broward is attracting tourists
 - 12.8 million visitors in 2017
- Broward is getting older
 - Between 2015 and 2030, Broward's 60+ population will increase 48 percent – nearly half of that in the 75 and older age group



The number of Americans ages 65 and older is set to **explode** from more than 46 million today to over 98 million by 2060 - nearly 20 million will be age **85 and older.**

U.S. adults 65 and older will **outnumber children**


for the first time in our history by the year 2030

Florida has the highest concentration of older residents in the U.S.

Broward has the fastest growing 85+ The gre	atest population shift
population in the state - projected to in Browa	ard will occur within the
grow by 31.9% nex	t 5-10 years
from 47,674 to more than when 236,	.663 older adults go from
63,000 by 2030 age	es 55-64 to 60-74

Older adults 65+ currently make up 22.5% of Broward's Population -

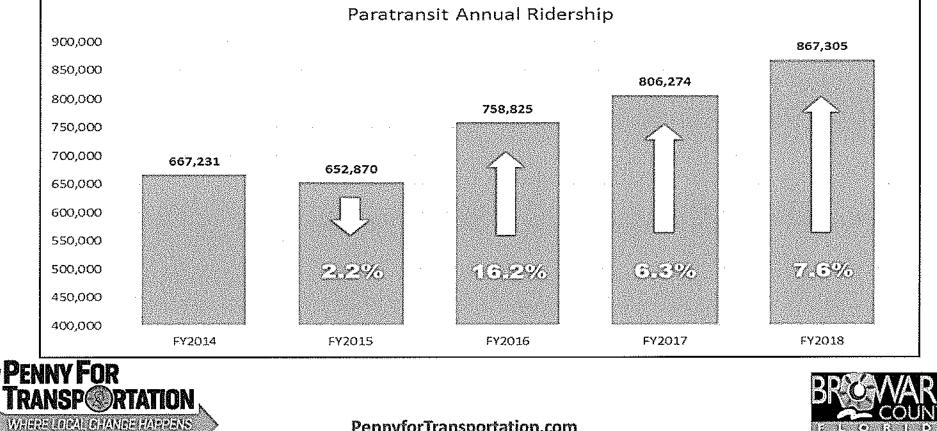
or nearly 430,000 residents



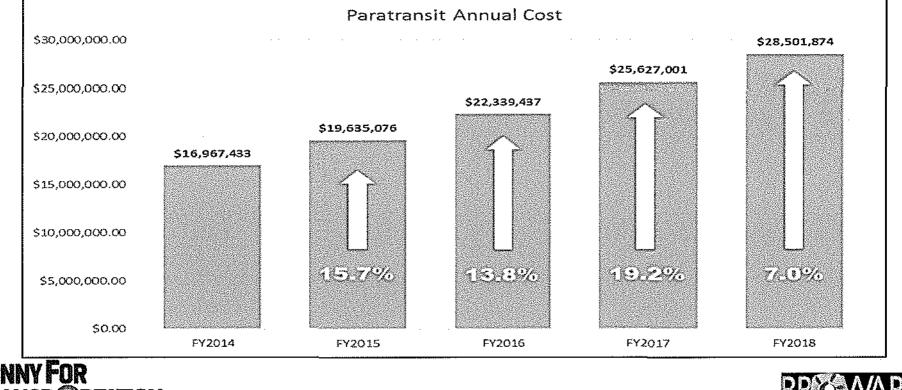
Broward's 80-84 population will grow by more »Į\$'zje than 73% in the next 12 years 2(1)[:

Sources: Florida Department of Elder Affairs, Florida Chamber of Commerce, U.S. Census Bureau, DataUSA, and Population Resource Bureau

TOPS Paratransit Program Ridership Increasing



TOPS Paratransit Program Costs





Broward County Challenges





- 2017 Median Home Sales Price = \$340,000
- Median Income = \$64,100
- Owner Affordability Gap = \$145,000
- 14 percent reduction in homeownership
- 32 percent increase in renters
- Current average fair market rent for a 2-bedroom is \$1,858/mo



Broward County Challenges

- Even now, in a time of "economic recovery" and low unemployment (Broward's rate has been below 4% for 2018**), Broward's poverty rate remains around 13%*
- The average Broward household has two cars***
- Less than 2% of Broward residents regularly utilize public transportation****
- Household could save up to \$10,000/yr without the expenses of a car****

*U.S. Census data; ** Bureau of Labor Statistics; ***American Community Survey; ****Broward County Transportation data; *****American Public Transit Association





What Others See When Evaluating Our Area as a Destination (for business or pleasure)

The Washington Post published a comprehensive piece comparing our region to other metropolitan areas across the nation and found the % of income spent on housing and transportation was the worst – 63% on average

Visitors coming from places where public transportation is plentiful find ours lacking*

(*Thrillist, 2017 article)





What Our Community Is Saying...

- Members of the public consistently rank traffic congestion and signal synchronization as priorities for Broward County
- Safer bicycling (bike lanes and paths) and pedestrian amenities (sidewalks, lighting) are also identified as critical
- Expanding the amount of greenways (open recreational pathways connected across the county) is popular with our residents
- Better coverage, reliability and frequency of public transit is needed
- Roadway flooding and drainage issues need to be addressed





Benefits of Multi-Modal Transportation

Adding more greenways, bicycle and pedestrian amenities can:

- Reduce vehicle emissions
- Decrease costs to maintain our roads
- Improve public safety, especially around schools
- Help us remain competitive as a destination for business and travel

People use public transportation when it is dependable, reliable, convenient and affordable*

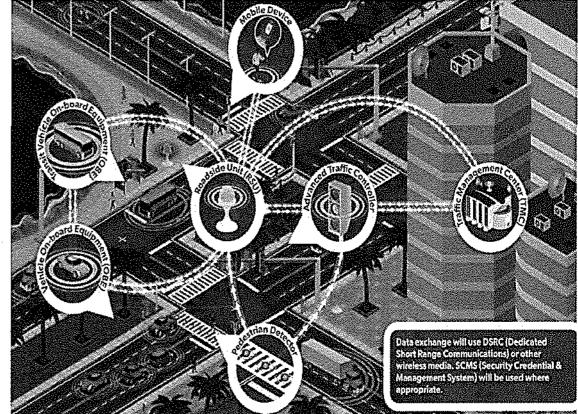
(*APTA)





Technology Is Changing How People Move Around

- Planning for rapidly evolving transportation technology:
 - Autonomous and connected vehicles
 - Advanced wayfinding, trip-planning, and parking apps
 - Higher-occupancy travel modes
- County's long-term plans include flexibility to respond to and quickly adopt new technologies





How Transportation in Broward is Funded Today

- Transportation programs are currently funded primarily with gas tax revenues which have not increased in 20 years because more fuel efficient cars mean less gas tax revenue
- Broward receives the lowest amount of funding per capita for roadway projects of any county in Florida: \$34*
- Many planned Broward transportation projects were deferred during the economic downturn to keep taxes low
- In the last 10 years, 63 out of the 67 Florida counties have levied surtaxes – Broward County has not*


(*Source: Florida Assoc. of Counties)



BRC WARD

The Proposal: A Penny for Transportation

A dedicated source of funding for countywide transportation system improvements through the levy of a 30-year, 1 cent surtax.








Why a Surtax

- Approximately 30 percent of revenues would be paid by non-Broward residents, including our millions of visitors and tourists
- Having a local, dedicated source of revenue has been estimated to leverage at least \$3 billion in matching funds from federal, state, and other sources that are currently going to other counties and states*







A Plan That Works For Broward

- 476 road, traffic, signal, bridge, technology and safety improvements
- More than 700 city-requested transportation improvements
- Full funding for existing Community Shuttles and expanded service
- Full funding for on-demand transportation services for people with disabling conditions (Paratransit)
- Designing local transit service intended to offer more reliable, responsive, accessible system
- Light rail along locally supported, studied, and approved corridors

East-west and north-south connectivity projects are prioritized, as is the demonstrated ability to reduce congestion





Project Highlights

- New technologies creating "smart signals" intended to reduce traffic congestion and wait time
- More school safety zones
- Resiliency and roadway drainage improvements (intended to reduce flooding)
- 122 intersections reconfigured to increase traffic flow and reduce bottlenecks across the county
- Expanded, connected fiber optic network to support new technologies as they become available

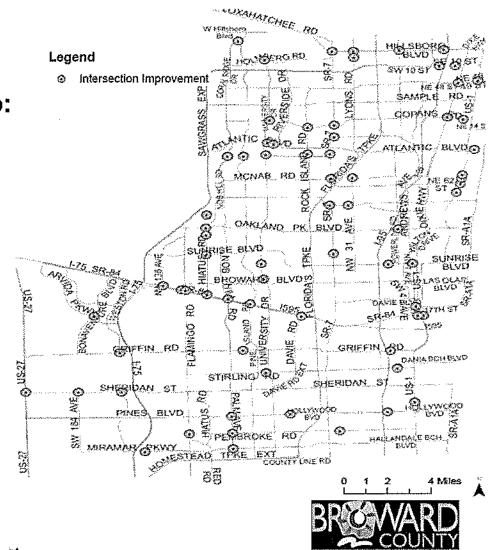


Let's Get Specific

Intersection improvements are designed to:

- Eliminate physical bottlenecks
 - County, State, and City intersections
 - Add turn lanes and through lanes
 - Increase turn lane length (contains more cars)
- Create less congestion
- Synchronize entire corridor (allows for more green-time of light signals along a stretch of roadway)

Additional locations under review by FDOT and may be added to State workplan or surtax plan in the near future

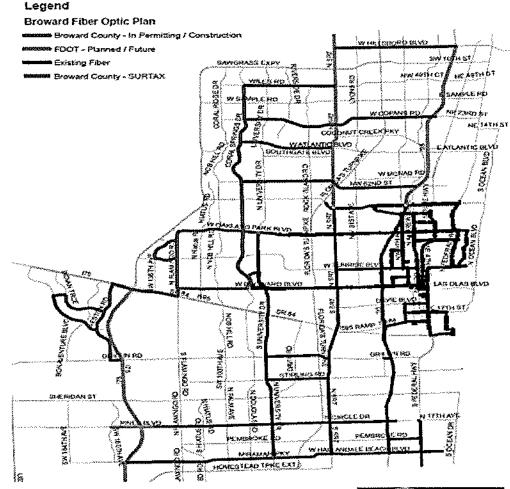




PennyforTransportation.com

Fiber Optic Network

- Create fiber optic "backbone"
- · "Close-the-loop" with existing fiber
- Shared use and installation with FDOT
- Support new signal technologies
- Support new transit technologies:
 - Transit Signal Priority
 - Queue Jumping
- Improve traffic network reliability and resiliency

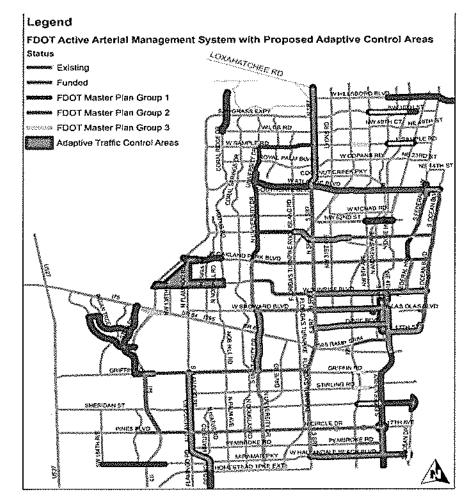






Adaptive Signal Control & Arterial Mgmt

- Requires fiber optic network
- Signal timing automatically "adapt" to realtime traffic
- Reduce delays due to train traffic and bridge openings
- Effective for areas with unpredictable traffic patterns
- Reduce duration of peak-hour congestion
- Potential impacts to side-street traffic will be carefully evaluated, monitored, addressed







Protecting the Taxpayer Investment

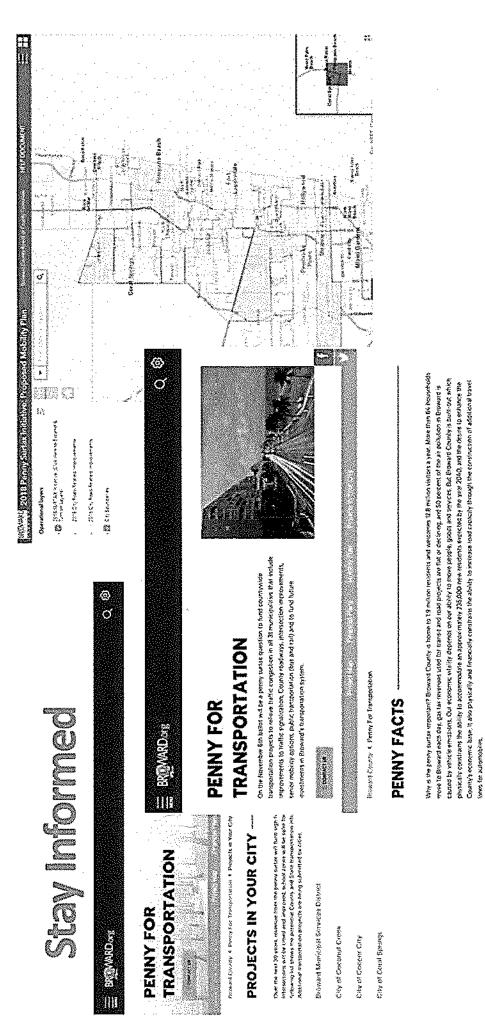
A 9-member Board ("Oversight Committee"), nominated by 7 independent community entities ("Appointing Authority"), will:

- Monitor revenue, expenses, assumptions and forecasts
- Evaluate projects for eligibility
- Remove politics from the project review process
- Track progress milestones
- Report on activities and offer transparency to the public

The Metropolitan Planning Organization, the federally-designated local transportation planning entity, will rank and prioritize projects annually and present funding recommendations











What's on the November 6th Ballot

FUNDING FOR COUNTYWIDE TRANSPORTATION SYSTEM IMPROVEMENTS THROUGH LEVY OF SURTAX

Shall countywide transportation improvements to reduce traffic congestion, improve roads and bridges, enhance traffic signal synchronization, develop safe sidewalks and bicycle pathways, expand and operate bus and special needs transportation, implement rail along approved corridors, and implement emerging transportation technologies, be funded by levying a thirty year, one percent sales surtax, paid by residents and visitors, with the proceeds held in a newly created trust fund and all expenditures overseen by an independent oversight board?



Election Information

Election Day: Tuesday, November 6 Request a Vote By Mail Ballot – <u>Browardsoe.org</u> Phone – 954-357-7050 Email- <u>elections@browardsoe.org</u>

Early Voting Schedule – October 22 – November 4, 2018

Dates/times – Daily, 7AM – 7PM

Elections Website - Browardsoe.org



Taxable Items



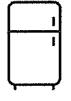


Dining

Clothing



Automobiles**



Appliances

Non-Taxable Items



Groceries*

TRANSP RTATION

PENNY FOR



Gas




Health/Medical



Prescriptions







COUNTY-PROPOSED SCHOOL ZONE SAFETY PROJECTS IN SURTAX PLAN

SCHOOL NAME	כוזיץ
COCONUT CREEK HIGH	COCONUT CREEK
THE NORTH BROWARD PREPARATORY SCHOOLS PRIVATE	COCONUT CREEK
EMBASSY CREEK ELEMENTARY	COOPER CITY
ATLANTIS ACADEMY	CORAL SPRINGS
IMAGINE CHARTER AT BROWARD	CORAL SPRINGS
MAPLEWOOD ELEMENTARY	CORAL SPRINGS
PARK SPRINGS ELEMENTARY	CORAL SPRINGS
PARKSIDE ELEMENTARY	CORAL SPRINGS
RAMBLEWOOD ELEMENTARY	CORAL SPRINGS
RENAISSANCE CHARTER OF CORAL SPRINGS	CORAL SPRINGS
WESTCHESTER ELEMENTARY	CORAL SPRINGS
BRAUSER MAIMONIDES ACADEMY	DANIA BEACH
COLLINS ELEMENTARY	DANIA BEACH
AMERICAN PREPARATORY ACADEMY PRIVATE	DAVIE
INDIAN RIDGE	DAVIE
WILLIAM T. MCFATTER TECHNICAL CENTER HIGH	DAVIE
SUMMIT-QUESTA MONTESSORI PRIVATE SCHOOL	DAVIE
DEERFIELD PARK ELEMENTARY	DEERFIELD BEACH
HIGHLANDS CHRISTIAN ACADEMY PRIVATE	DEERFIELD BEACH
ZION LUTHERAN CHRISTIAN PRIVATE	DEERFIELD BEACH
DEERFIELD BEACH HIGH SCHOOL	DEERFIELD BEACH
AMIKIDS GREATER FT. LAUDERDALE	FORT LAUDERDALE
BAYVIEW ELEMENTARY	FORT LAUDERDALE
FORT LAUDERDALE HIGH	FORT LAUDERDALE
THURGOOD MARSHALL ELEMENTARY	FORT LAUDERDALE
MOUNT BETHEL CHRISTIAN ACADEMY	FORT LAUDERDALE
PINE CREST PRIVATE SCHOOL	FORT LAUDERDALE
ROCK ISLAND ELEMENTARY	FORT LAUDERDALE
SHEPHERD OF THE COAST PRIVATE	FORT LAUDERDALE
SHERIDAN TECHNICAL HIGH - SPECIAL	FORT LAUDERDALE
STRANAHAN HIGH	FORT LAUDERDALE
TRINITY CENTRAL PRIVATE	FORT LAUDERDALE
WHIDDON-ROGERS EDUCATIONAL	FORT LAUDERDALE
APOLLO MIDDLE	HOLLYWOOD
ATTUCKS MIDDLE	HOLLYWOOD
BETHUNE, MARY M. ELEMENTARY	HOLLYWOOD
BOULEVARD HEIGHTS ELEMENTARY	ROLLYWOOD
HOLLYWOOD CHRISTIAN SCHOOL PRIVATE	HOLLYWOOD
HOLLYWOOD PARK ELEMENTARY	HOLLYWOOD
NATIVITY CATHOLIC PRIVATE	HOLLYWOOD
OAKRIDGE ELEMENTARY	HOLLYWOOD
SHERIDAN HILLS ELEMENTARY	HOLLYWOOD
SOUTH BROWARD HIGH	HOLLYWOOD
ST MARKS LUTHERAN PRIVATE	HOLLYWOOD
WEST HOLLYWOOD PRIVATE SCHOOL	HOLLYWOOD
SAINT HELEN CATHOLIC SCHOOL PRIVATE	LAUDERDALE LAKES
BROWARD ESTATES ELEMENTARY	LAUDERHILL
TRINITY CHRISTIAN SCHOOL PRIVATE	LIGHTHOUSE POINT
ABUNDANT LIFE CHRISTIAN ACADEMY	MARGATE
ATLANTIC WEST ELEMENTARY	MARGATE
HEBREW ACADEMY COMMUNITY SCHOOL PRIVATE	MARGATE
MARGATE ELEMENTARY	MARGATE
EVERGLADES HIGH	MIRAMAR
MIRAMAR ELEMENTARY	MIRAMAR

+

PERRY, ANNABEL C. ELEMENTARY PHYL'S ACADEMY PRIVATE SEA CASTLE ELEMENTARY SOMERSET EAST PREPARATORY ACADEMY SUNSHINE ELEMENTARY MORROW ELEMENTARY NORTH BROWARD ACADEMY OF EXCELLENCE CHARTER SILVER LAKES MIDDLE NORTHEAST HIGH KIDZ CHOICE CHARTER PANTHER RUN ELEMENTARY SILVER TRAIL MIDDLE MIRROR LAKE ELEMENTARY **OUR SAVIOR LUTHERAN PRIVATE** Drew Charles Resource Center CHARLES DREW ELEMENTARY BLANCHE ELY HIGH LIGHTHOUSE CHRISTIAN SCHOOL PRIVATE MARKHAM, C. ROBERT ELEMENTARY PARAGON CHARTER POMPANO BEACH MIDDLE SANDERS PARK ELEMENTARY SOMERSET ACADEMY POMPANO CHARTER SOMERSET PINES ACADEMY CHARTER WELLEBY ELEMENTARY TAMARAC ELEMENTARY MOUNT OLIVET SEVENTH-DAY ADVENTIST PRIVATE ANNUNCIATION CATHOLIC PRIVATE THREE VILLAGE MONTESSORI SCHOOL PRIVATE WESTON CHRISTIAN ACADEMY PRIVATE WILTON MANORS ELEMENTARY

MIRAMAR MIRAMAR MIRAMAR MIRAMAR MIRAMAR NORTH LAUDERDALE NORTH LAUDERDALE NORTH LAUDERDALE OAKLAND PARK PEMBROKE PINES PEMBROKE PINES PEMBROKE PINES PLANTATION PLANTATION POMPANO BEACH POMPANO BEACH POMPANO 8EACH POMPANO BEACH SUNRISE TAMARAC UNINCORPORATED WEST PARK WESTON WESTON WILTON MANORS

CITY-PROPOSED SCHOOL ZONE SAFETY PROJECTS IN SURTAX PLAN

.

JURISDICTION	PROJECT NAME	DESCRIPTION	
Fort Lauderdale	School Zone Safety Improvements : PINE CREST PRIVATE SCHOOL at 18TH AVENUE		
Fort Lauderdale	Safe Routes to School : WALKER ELMENTARY	NW 4 STREET	
Fort Lauderdale	Safe Routes to School : STRANAHAN HIGH	SIDEWALKS	
Fort Lauderdale	Safe Routes to School : OUR LADY QUEEN OF MARTYRS	SW 28TH AVE & SW 11TH CT	
Fort Lauderdale	Safe Routes to School : FORT LAUDERDALE HIGH	SIDEWALKS (16 ST & 17THCT)	
Tamarac	School Zones	School Zone upgrades and expansion - various locations Citywide	
Weston	Indian Trace Elementary School	School Zone Safety Improvements / Lake view Dr, Royal Poinciana, Saddle Club Rd	
Dania Beach	Healthy Community Zone	Sidewalk improvements and safety enhancements to schools walking routes	
Coconut Creek	Johnson Road Greenway	Construct 12-foot wide concrete shared use path linking Lakeside Park and Tradewinds Elementary School to the Recreation Complex and Lyons Creek Middle School. (CSUP)	
Oakland Park	Oakland Park Elementary School Sidewalk Network	Infill of sidewalks around Oakland Park Elementary School. From Oakland Park Blvd. north to NE 38th Street (Park Lane) and from NE 2nd Avenue east to Dixie Highway.	
Oakland Park	Lloyd Estates Elementary School Safe Routes	Continuous sidewalk system to Lloyd Estates Elementary School, Project boundaries are from Powerline Rd. east to Andrews Avenue and from NW 38th Street north to NW 44th Street.	

.

*